

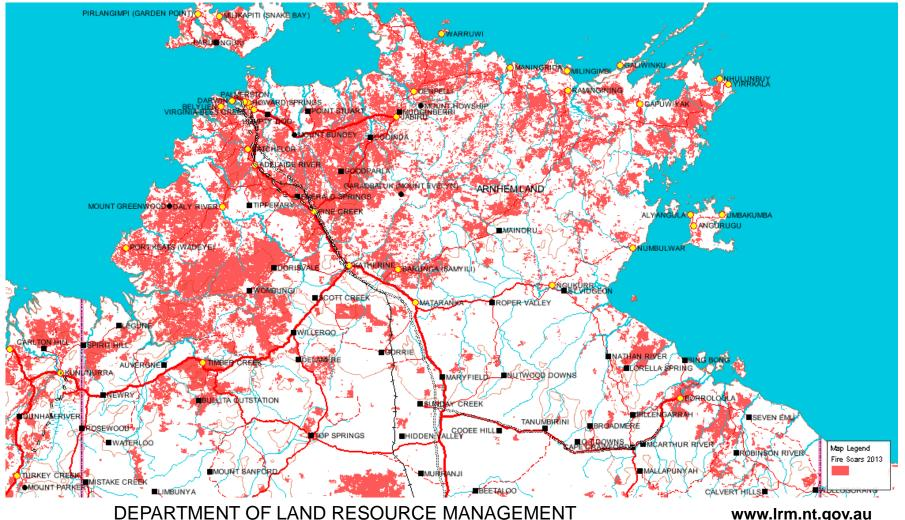
DEPARTMENT OF LAND RESOURCE MANAGEMENT

North Australia Fire Managers Presentation

Bushfires NT

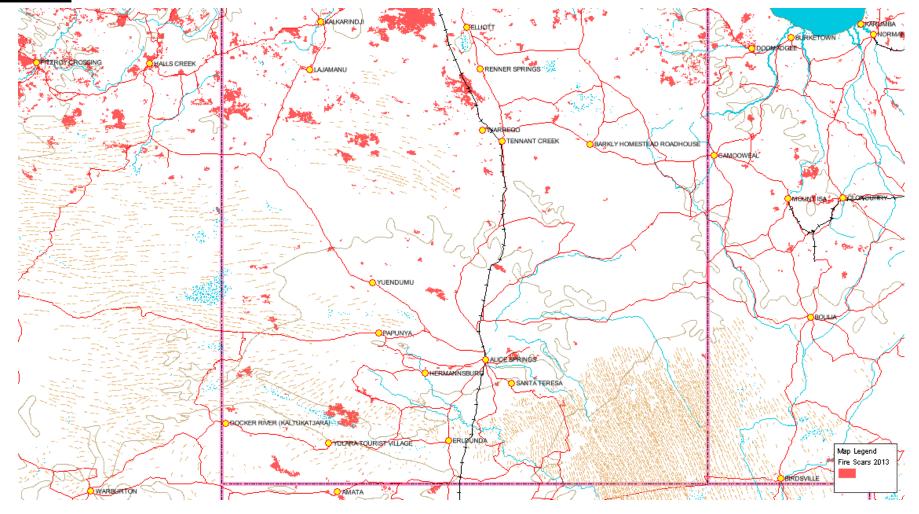


Fire Scars 2013





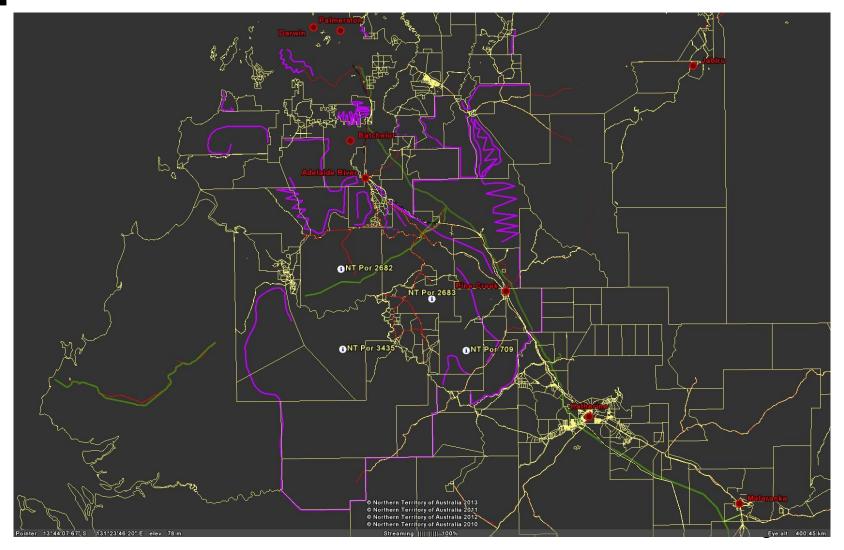
Fire Scars 2013



DEPARTMENT OF LAND RESOURCE MANAGEMENT

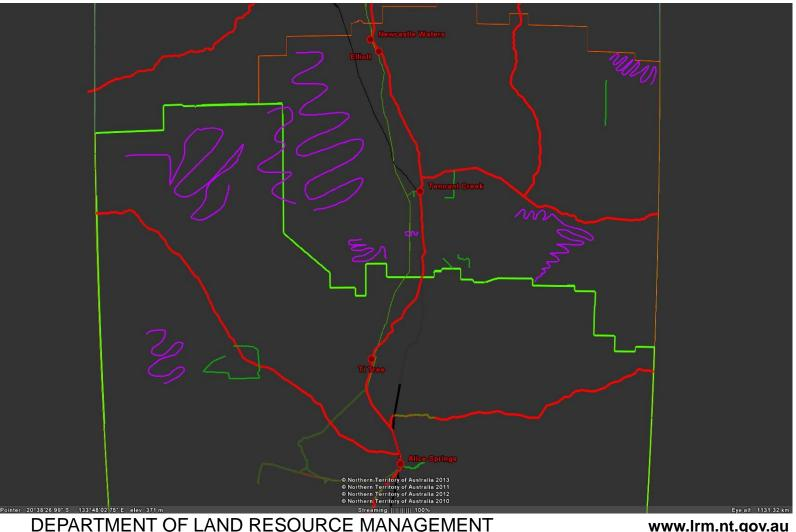


Aerial Burning North 2014



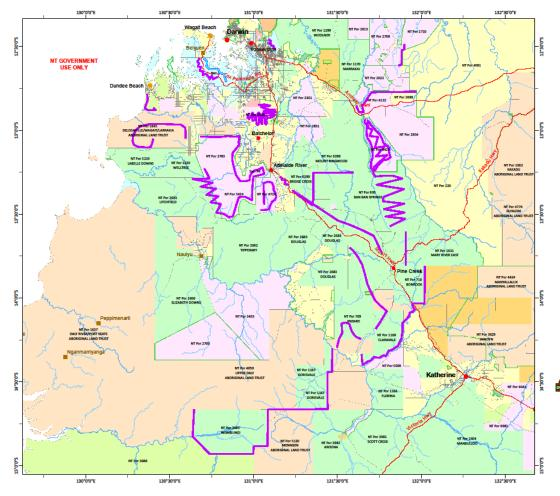


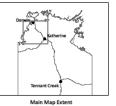
Aerial Burning South 2014






Strategic Breaks and Fuel Reduction Volunteer Brigades







DATA SOURCE: APS lines: Bushfires NT, DLRM Cadastre, Roads, Towns - Dept. Lands, Manning and Environment Drainage - 250k topography, Geoscience Australia 2006



O Northern Territory of Australia

Aerial Prescribed Burning Program Arafura and Vernon Regions 2014

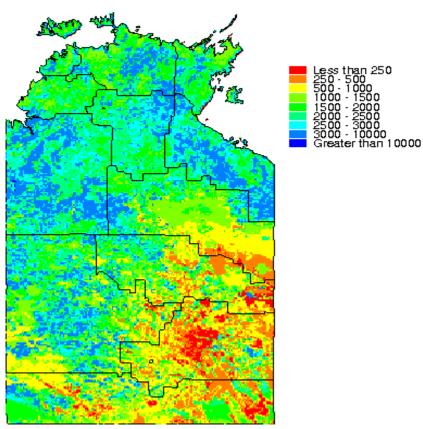
Proposed Program Area Land Tenure Type

DEPARTMENT OF LAND RESOURCE MANAGEMENT



TSDM to June 14

Total Standing Dry Matter (kg DM/ha) May 2014



www.LongPaddock.qld.gov.au

DEPARTMENT OF LAND RESOURCE MANAGEMENT



Relative Rainfall July13 – June 14

Range

Average

Extremely low Well below average Below Average

Above average (7 Well above average (8 Extremely high (9 White = Seasonally dry

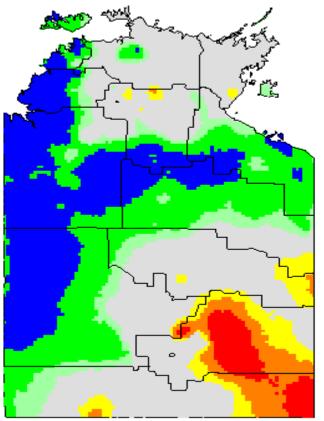
(percentile)

(0-10) (10-20) (20-30)

(30-70)

(70-80) (80-90) (90-100)

Rainfall Relative to Historical Records July 2013 to June 2014



DEPARTMENT OF LAND RESOURCE MANAGEMENT



Fire Scars 2014 - end of June

