# IMPROVED ASSESSMENT OF GRASSLAND FUELS IN MULTIPLE JURISDICTIONS ACROSS AUSTRALIA

**Presented by: Danielle Wright (Martin)** 

Co-authors: Alen Slijepcevic, David Nichols, Rachel Bessell, Susan

Kidnie, Alex Chen





# **Outline**

Grassland Curing Assessment
Grassland Fire Behaviour
Grassland Fuel Load Assessment





# **Grassland curing**

Grassland Curing (defined as the drying out of grass):

- has a significant impact on the ability for fires to spread in grasslands
- is an essential input in fire spread models and in the Australian Grassland Fire Danger Index (GFDI)
- Operational curing assessment varies
   between jurisdictions providing inconsistent
   FDRs from one state to the next.

We need more accurate and consistent curing data for accurate FDRs across the country!

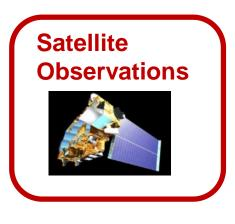






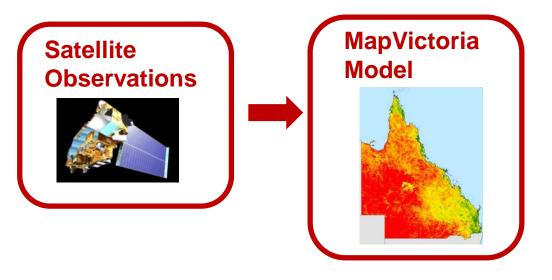







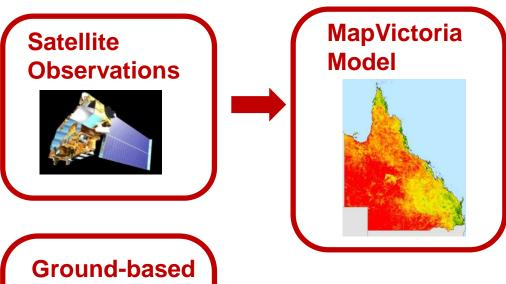








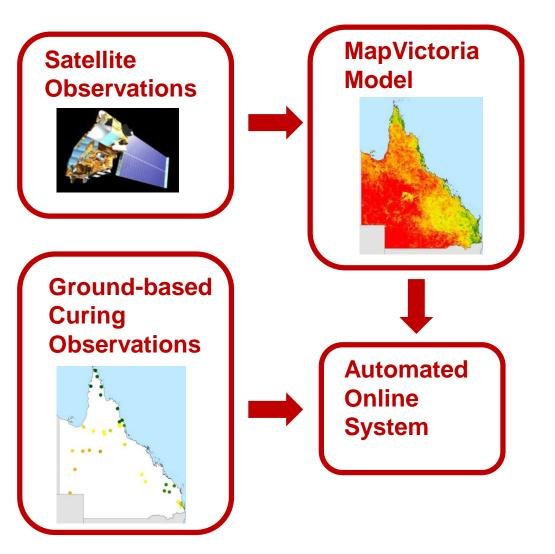






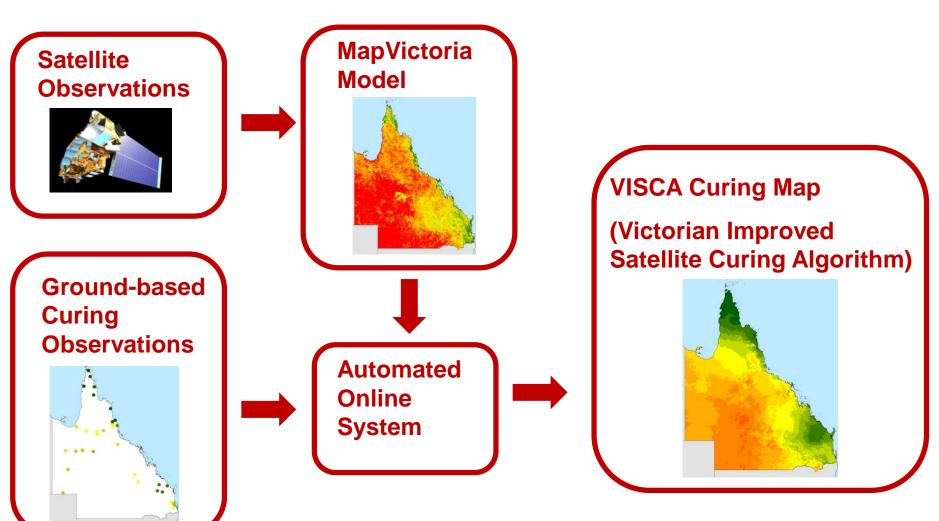






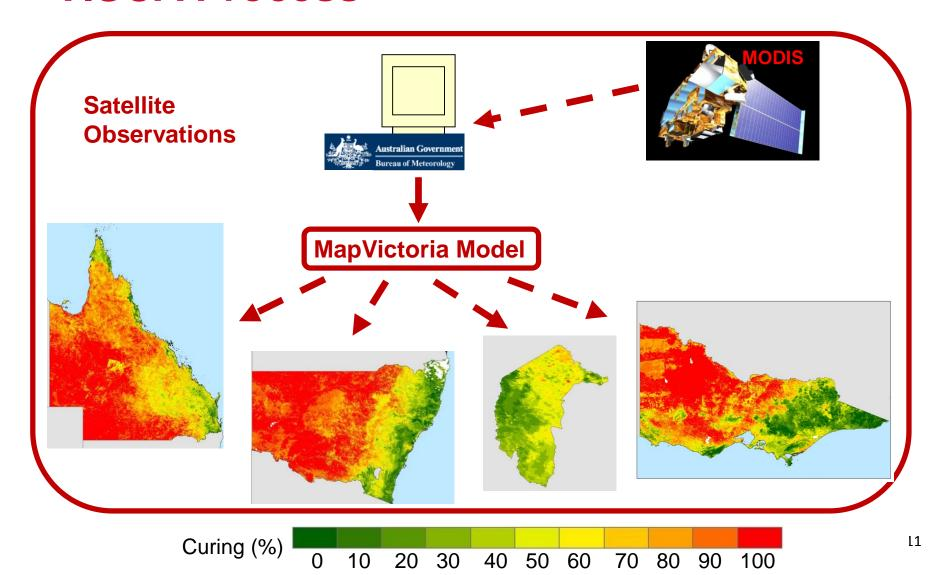






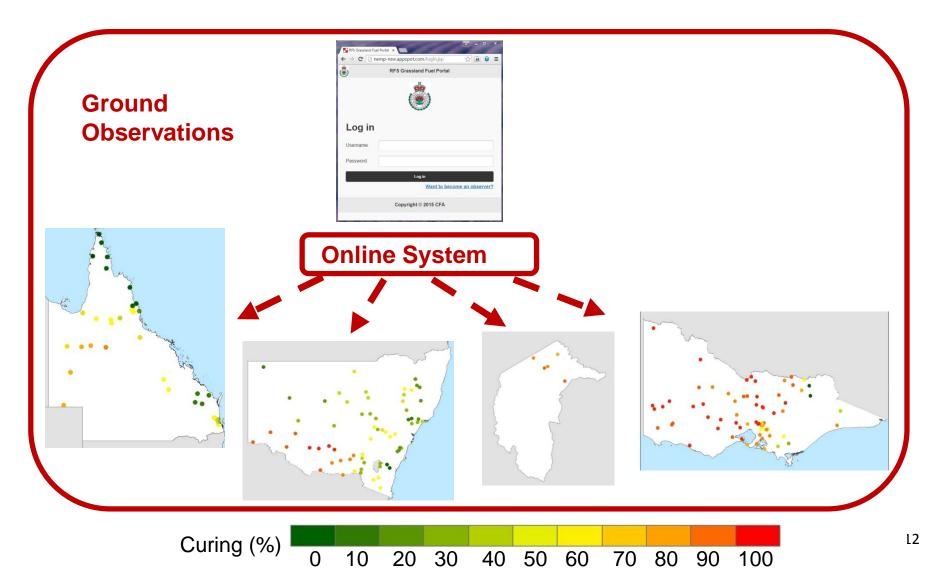






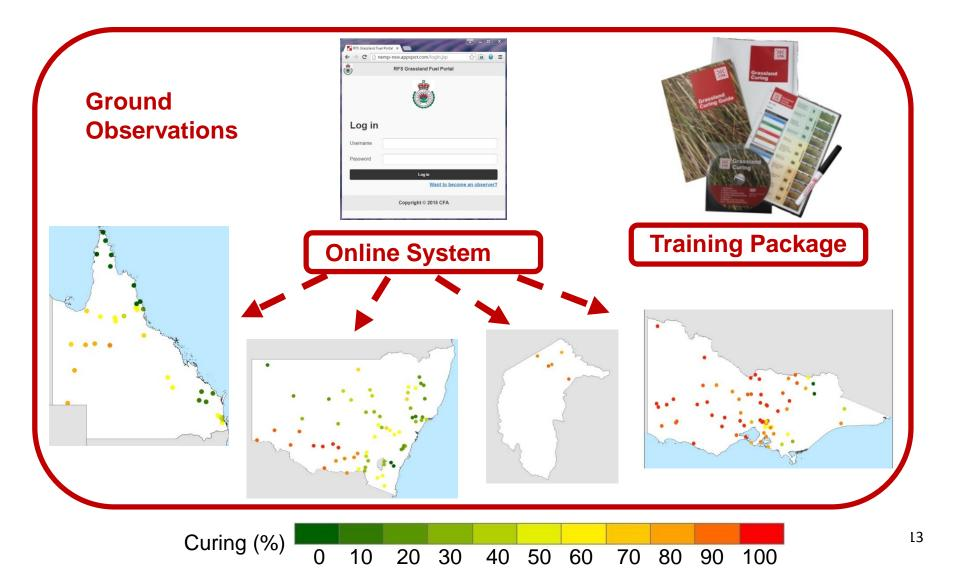






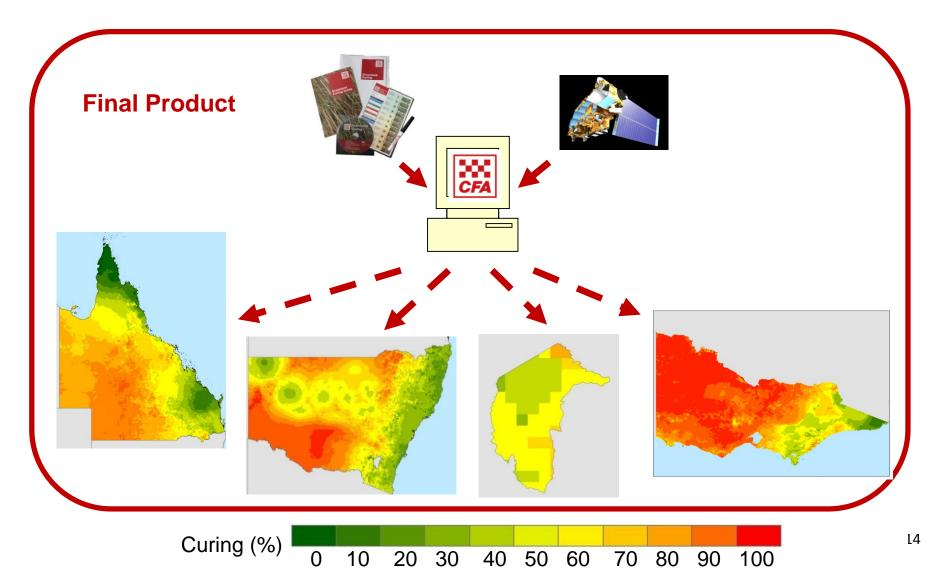











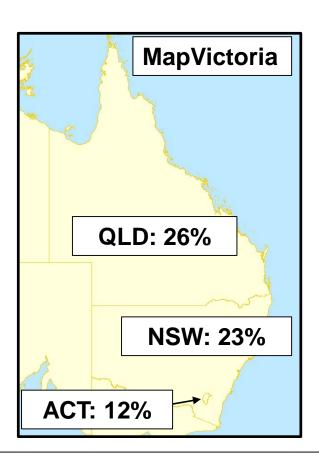






# Performance of MapVictoria

#### **Root Mean Square Error**



#### Over-estimation

- Urban areas
- Bare soil/sand
- Yellow flowers

#### Under-estimation

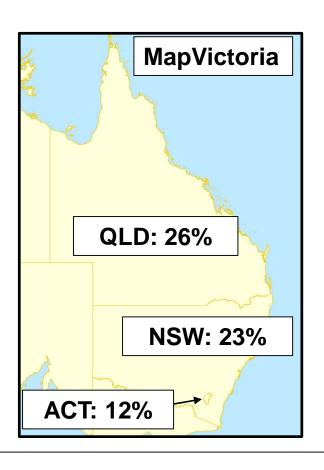
- Woody vegetation
- Secondary grass growth after rainfall

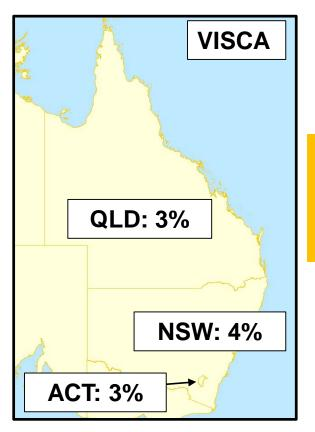




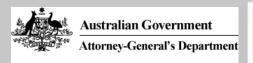
# Performance of MapVictoria and VISCA

#### **Root Mean Square Error**





VISCA has reduced the RMSE dramatically!





# **Summary**

#### So far

- We need more accurate and consistent curing data for accurate FDRs across the country
- MapVictoria has been used operationally for GFDI input or fire behaviour modelling in VIC, QLD, NSW, ACT, and TAS.
- VISCA and the online system has been trialled for QLD, NSW, and ACT.
- VISCA has already improved the accuracy of grassland curing.

#### In the next phase

- Ground observations need to be accessed by neighbouring jurisdictions to improve consistency across borders.
- For future operational deployment, CFA is continuing the trial for QLD, NSW, and ACT, and is commencing the trial for SA and TAS









# **Grassland Curing Experimental Burns**

- From 2013-2014, CFA and CSIRO conducted grassland experimental burns in Victoria to determine the effect of curing on Rate of Spread (ROS) in partially cured grasslands.
- From 2015 onwards, CFA and CSIRO have collaborated with QFES and NSW RFS to conduct further burns in Queensland and NSW.



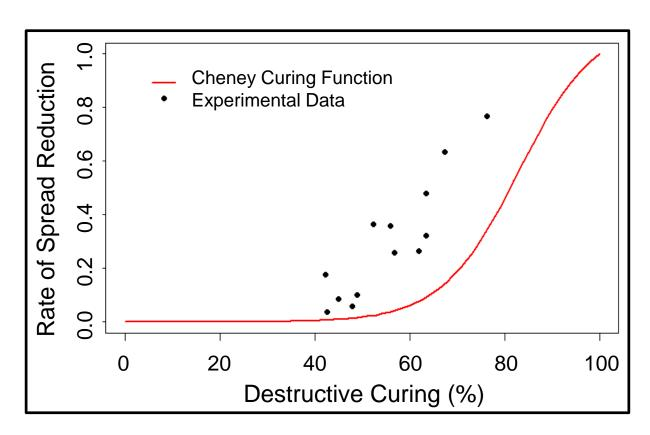








### **Victorian Results**



Existing fire spread models underpredict the rate of spread in partially cured grasslands

Fire can spread at lower curing levels than previously believed

Cheney Curing Function vs Experimental Data (Source: Susan Kidnie, CFA)







# **Summary**

#### So far

- Results from Victoria demonstrate that existing fire spread models underpredict the rate of spread in partially cured grasslands
- Fire can spread at lower curing levels than previously believed

#### In the next phase

- Further experimental burns in NSW and QLD will improve our understanding of grassfire behaviour for different grass types.
- The fire behaviour research will improve the curing function in existing fire behaviour models

# **Grassland Fuel Load Assessment**





# **Operational Fuel Load**

Fuel load has a significant impact on FDRs!



In Victoria: a single fuel load value of **4.5 t/ha** is used state-wide for GFDI input.

- 4.5 t/ha does not represent the variability of fuel load across the state
- 4.5 t/ha is generally an overestimate of fuel load, resulting in over-estimating FDRs

Across Australia: various fuel load values are used, providing inconsistent inputs into FDRs

#### **Fuel Load Methods**

CFA and Melbourne Uni have tested field methods for fuel load assessment throughout Victoria.

- Destructive Sampling
- Robel Pole (most accurate)
- Rising Plate (most accurate)
- Photos (horizontal/vertical)
- Visual assessment

CFA aims to incorporate a number of datasets to better estimate fuel load operationally:

- Remote sensing
- Pasture growth models
- Ground-based validation





# **Summary**

#### So far

- Methods have been investigated in Victoria.
- The most accurate methods are the Robel Pole and Rising Plate meter

#### In the next phase

- Field methods are being tested in other jurisdictions
- Overall, improved estimates of fuel load should provide more accurate GFDI calculations and fire behaviour predictions.

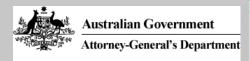
#### **Final Comments**

We need more accurate and consistent curing data for accurate FDRs across the country! The combination of ground-based data and satellite data has already improved operational curing assessment in Victoria

Fuel load has a significant impact on FDRs. Operational input needs to be improved in all jurisdictions.

Existing fire spread models under-predict the ROS in grasslands. Fire can spread at lower curing levels than previously believed

Overall, with support from multiple jurisdictions, the NEMP grassland research will improve inputs into FDRs and fire behaviour predictions





# Thank you

For financial support: Commonwealth Attorney General's Department National **Emergency Management Projects** 

For field observations (presented): Queensland Fire and Emergency Services; NSW Rural Fire Service; ACT Parks and Conservation Service, Country Fire Authority, and Commonwealth Scientific and Industrial Research Organisation

For ongoing support: Queensland Fire and Emergency Services; NSW Rural Fire Service; ACT Rural Fire Service; ACT Parks and Conservation Service; ACT Emergency Services Agency; Tasmania Fire Service; Tasmania Parks and Wildlife Service; SA Country Fire Service; SA Department of Environment, Water and Natural Resources; WA Department of Parks and Wildlife; Charles Darwin University, University of Melbourne; Commonwealth Scientific and Industrial Research Organisation; Bureau of Meteorology; and Country Fire Authority