OPERATION COOL BURN 2016

James Haig

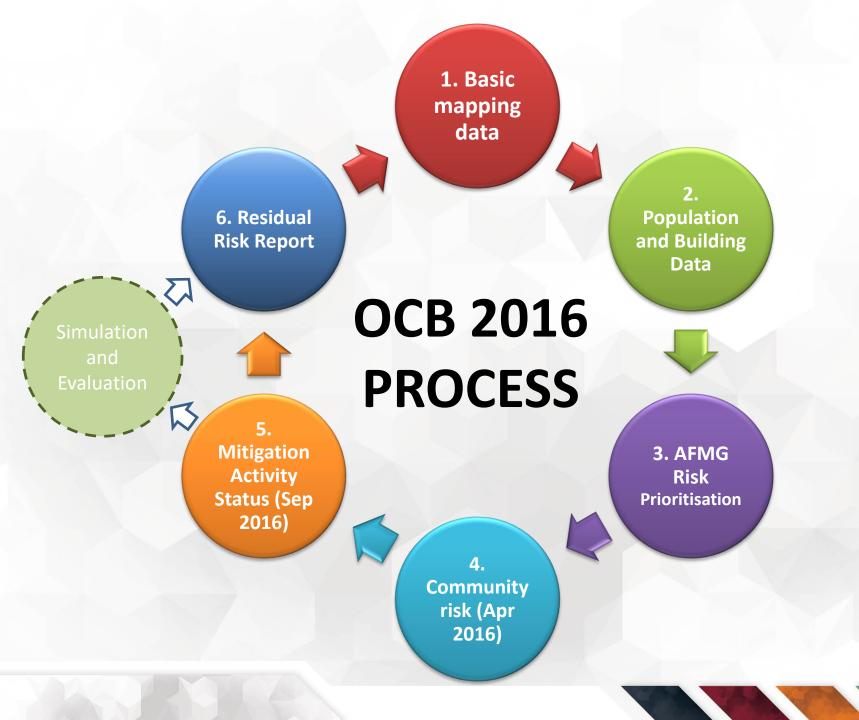
Queensland Fire and Emergency Services

20 June 2017

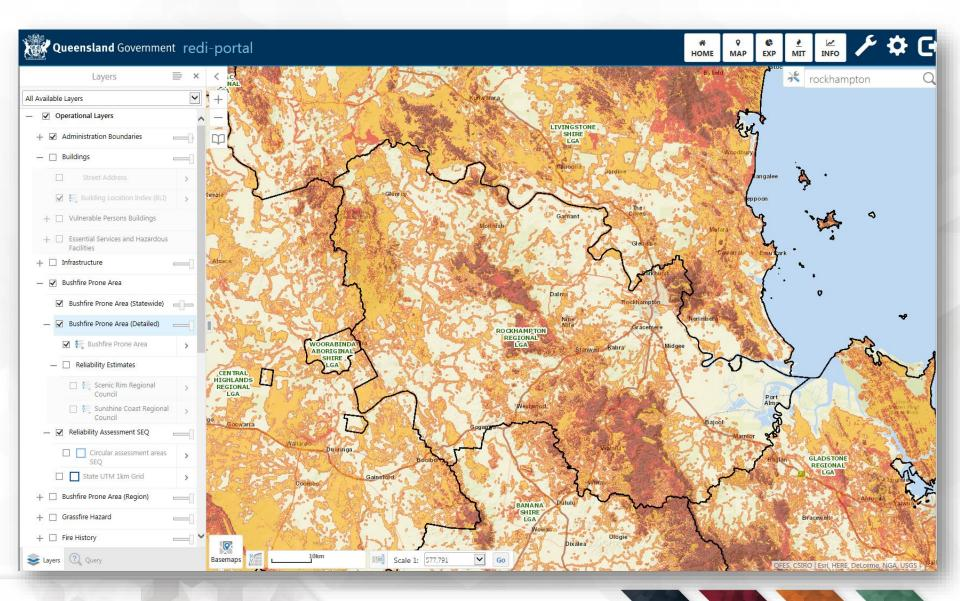




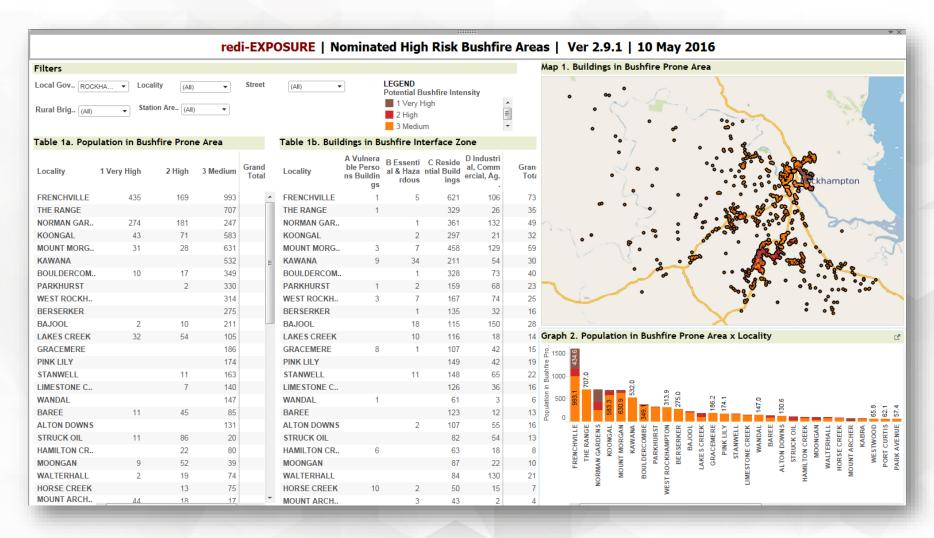




1. Basic Mapping Data



2. Population and Building Data



3. AFMG Bushfire Risk Prioritisation

































ROCKHAMPTON FIRE MANAGEMENT GROUP

ROCKHAMPTON REGIONAL COUNCIL

OPERATION COOL BURN 2016 BUSHFIRE RISK MITIGATION PLAN

1 May 2016 to 31 July 2016

30 JUNE 2016

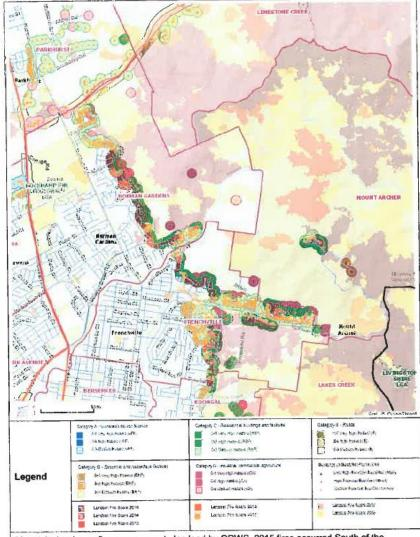
5. Membership

Members of the Rockhampton AFMG March 2016 are listed below:

Name	Position Title	Organisation	Email Address
Wayne Kapernick	Area Director	QFES- RFSQ- Rockhampton	Wayne.Kapernick@qfes.qld.qov.au
Craig Adams	Bushfire Safety Officer	QFES – RFSQ - Central	Craig.Adams@gfes.gld.gov.au
Steve Shaw	Izone Officer	QFES – F & R - Central	Stephen.Shaw@qfes.qld.gov.au
Col May	Zone Commander	QFES – F & R - Rockhampton	Colin.May@qfes.qld.gov.au
Sam Williams	Disaster Management Officer	Rockhampton Regional Council	Sam.williams@rrc.qld.gov.au
Scott Brook	Ranger in Charge	QPWS Rockhampton	scott.brook@nprsr.qld.gov.au
Des Buckenham	Senior Ranger	Dept Natural Resources and Mines	des.buckenham@dnrm.qld.gov.au
Colin Weeks	Fitzroy Group Officer	QFES - RFSQ - Rockhampton	kelcolin@bigpond.com
Dion Auriac		Transport and Main Roads	Dion.p.auriac@tmr.qld.gov.au
Lionel Toon	Stanwell Rural Fire Brigade	RFSQ	
Darrell Kelly	Kalapa Rural Fire Brigade	RFSQ	
Craig Magick	Area Director	QFES- RFSQ - Gladstone	Craig.Magick@qfes.qld.gov.au
Shaun Weldon		Queensland Rail	shaun.weldon@qr.com.au
Vic Maluga	Assets Manager	Auirzon	
Nigel Holmes		Environmental Heritage protection	nigel.holmes@ehp.qld.gov.au
Dan Witten		QPWS Parks & Wildlife	Dan.witten@nprsr.qld.gov.au
Michelle Brook		QPWS – Parks & Wildlife	michelle.brook@npsr.qld.gov.au
Reuben Whitlock		Ergon Energy	reuben.whitlock@ergon.com.au
Robert Ferguson	Area Director	QFES – QFRS Rockhampton	Robert,Ferguson@qfes.qld.gov.au
Ewan Cayzer	Assistant Commissioner	QFES - QFRS Central	Ewan.Cayzer@qfes.qld.gov.au

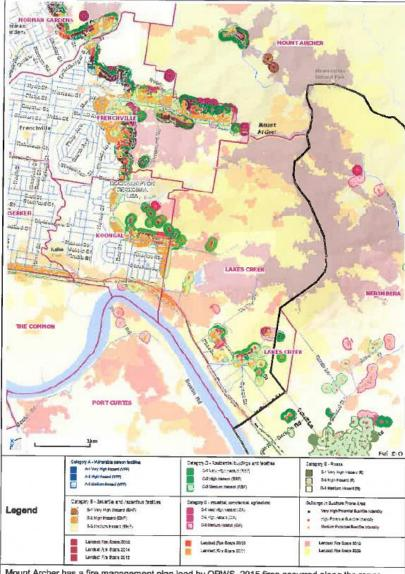
7.2 AFMG Priority Localities

7.2.1 Map 8. Priority 1 & 2 & 3 - Frenchville, Norman Gardens and Mount Archer



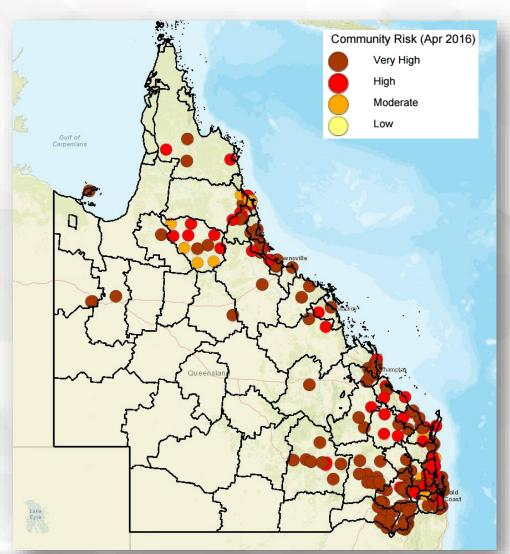
Mount Archer has a fire management plan lead by QPWS. 2015 fires occurred South of the Yeppoon Road from Sunset Avenue, Norman Gardens to Kilpatricks Track near access 9. The Mount Archer community is accessed via a one-way access, Pilbeam Drive. A fire line has been established for mitigation and wildfire purposes at the foothills of Mount Archer. Mount Archer planned mitigation burn activities are near Guthrie Street and south east of the Mount Archer Community.

7.2.2 Map 9. Priority 4 & 5 - Koongal & Lakes Creek



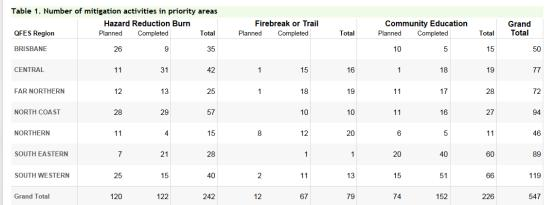
Mount Archer has a fire management plan lead by QPWS. 2015 fires occurred along the range near Mount Dick on the Berserker Ranges in the Lakes Creek, Nerimbera area behind the holding yards for the meatworks. A fire line has been established for mitigation and wildfire purposes at the foothills of Mount Archer. Mount Archer planned mitigation burn activities are near Rockonia Road in the Koongal, Lake Creek area.

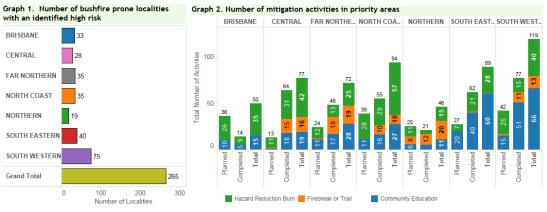
4. Community Risk (April 2016)

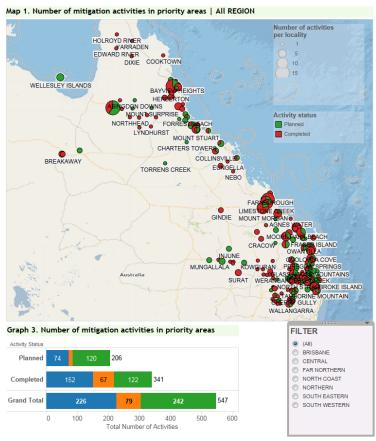


5. Mitigation Activity Status (end OCB)

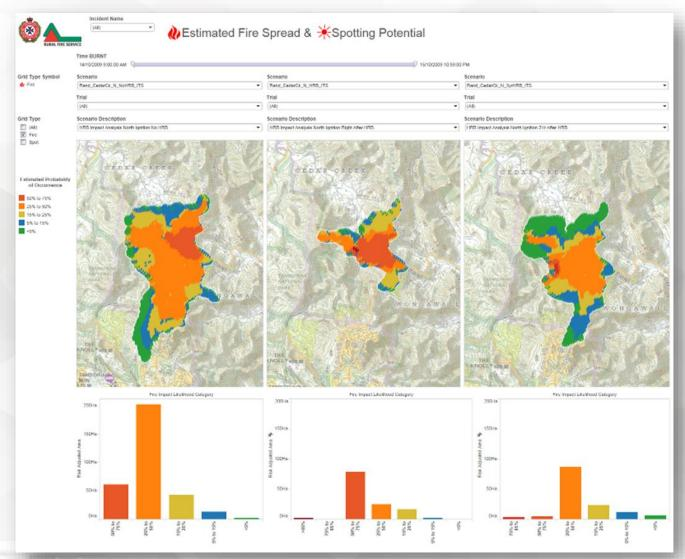
Operation Cool Burn 2016 | Progress Report 12 | 13 September 2016



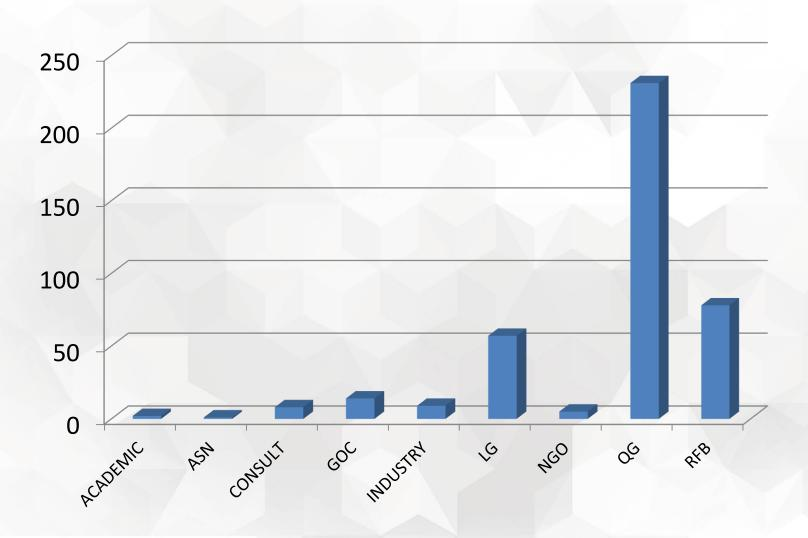




Evaluation of mitigation actions



REDI-PORTAL Users (Sep 2016)



Towards OCB 2017

OCB 2016 Review

Updated OCB 2017 Strategic Plan

Updated OCB 2017 BRMP Template and Rolling Plan Approach

REDI-PORTAL Roll-out to Rural Brigades, Agencies, Local Governments

AFMG Pre-season planning for OCB 2017

Improved Evaluation and Data Capture for OCB 2017

Further Questions